

International Workshop on Computational GeoInformatics

in conjunction with

The 2009 International Conference on **Computational Science and its Applications** (ICCSA 2009) www.iccsa.org

June 29-July 2, 2009 College of Electronics and Information, Kyung Hee University-Global Campus, Yongin (Korea)


CALL FOR PAPERS SUBMISSION DEADLINE: February 23d, 2009

Workshop Description


The Computational GeoInformatics is a workshop within the 2009 International Conference on Computational Science and its Applications (ICCSA 2009). It aims at bringing together researchers and developers from different disciplines working with geospatial information. The workshop focuses on computational aspects of Geographical Information Systems (GIS), more specifically on the management and processing of 2D & 3D spatial data, including temporal aspects and uncertainty.

Topics of interest include, but are not necessarily limited to, the following:

- novel geospatial data processing and management mechanisms
- spatiotemporal data modelling and reasoning
- 3D modelling and GIS
- modelling and analysis of terrains
- modelling uncertainty in geospatial information
- spatial and spatiotemporal statistics
- geospatial and spatiotemporal data mining and outlier detection
- use of computational geometry for GIS problems
- automated mapping and map generalisation use of intelligent and dense wireless sensor networks for GIS
- fine-grained, terrestrial monitoring platforms
- geo-visualisation and geo-visual analytics
- visualisation of geospatial uncertainty
- new applications of GIS such as crisis management, environmental
- monitoring, oceanography, 3D cadastre, traffic management, etc.



Submission



We invite you to submit a paper of 10-16 pages (theme paper) formatted in Lecture Notes in Computer Science (LNCS) Springer style. For templates of the paper please consult author instructions from the conference web page (http://www.iccsa.org/author-instructions).

The submission must be camera-ready and formatted according to the rules of LNCS. Electronic submissions in PS, PDF, or LaTex (please also submit all .eps, .dvi, and .ps files). MS Word submissions will also be accepted.

Please submit your paper through the CyberChair electronic submission system, available at http://cyb09.iccsa.org/

During submission you will be asked to submit your abstract to the CyberChair: please don't forget to select CompGeo workshop from the drop-down list of all workshops.

Proceedings

Papers accepted to CompGeo'09 will be published in the ICCSA Conference proceedings, in Springer-Verlag Lecture Notes in Computer Science (LNCS) series.

Important Dates

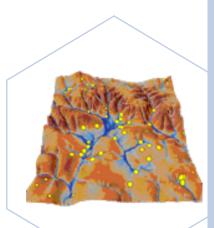
February 23d, 2009: March 24th, 2009: April 12th, 2009:

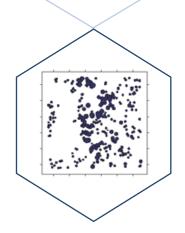
Deadline for paper submission. Notification of Acceptance Camera Ready Papers and Pre-registration. June 29th - July 2nd, 2009: ICCSA'09 conference in Yongin (Korea)

Organising Committee

Arta Dilo (Delft University of Technology, the Netherlands) email: a.dilo@tudelft.nl Hugo Ledoux (Delft University of Technology, the Netherlands) email: h.ledoux@tudelft.nl Nirvana Meratnia (University of Twente, the Netherlands) email: N.Meratnia@ewi.utwente.nl

Program Committee





Fusun Balik-Sanli (Yildiz Technical University, Turkey) Roland Billen (Université de Liège, Belgium) Gloria Bordogna (Bergamo University, Italy) Rolf A. de By (ITC, the Netherlands) Pravesh Debba (University of South Africa, South Africa) Rodolphe Devillers (Memorial University of Newfoundland, Canada) Tal Feingersh (Bar-Kal Systems Engineering Ltd, Israel) Peter Fisher (City University, UK) Christopher M. Gold (University of Glamorgan, UK) Muki Haklay (University College London, UK) Jan-Henrik Haunert (University of Hannover, Germany) Gerard Heuvelink (Wageningen University, the Netherlands) Tomislav Hengl (University of Amsterdam, the Netherlands) Robert Jeansoulin (Institute Gaspard-Monge, France) Wolfgang Kainz (University of Vienna, Austria) Baris Kazar (Oracle Inc., USA) Etien Koua (Disaster Prevention & Preparedness Agency, UNDP Ethiopia) Zhilin Li (Hong Kong Polytechnic University, Hong Kong) Krzysztof Matuk (Bialystok Technical University, Poland) Mir-Abolfazl Mostafavi (Laval University, Canada) Peter van Oosterom (TU Delft, the Netherlands) Jacynthe Pouliot (Laval University, Canada) Alfred Stein (ITC, the Netherlands) Ulanbek Turdukulov (ITC, the Netherlands) Robert Weibel (University of Zurich, Switzerland) Peter Woodsford (1Spatial and Snowflake Software, UK) Sisi Zlatanova (TU Delft, the Netherlands)

Hugo Ledoux

Delft University of Technology OTB, Section GIS-technology P.O. Box 5030, 2600 GA Delft, NL Email: H.Ledoux@tudelft.nl Tel: +31 15 27 86114